Current Watches and Warnings

A **Hurricane Warning** is in effect from Morgan City, Louisiana (LA) to the Mississippi/Alabama border; Lake Pontchartrain, Lake Maurepas, and Metropolitan New Orleans

A **Storm Surge Warning** is in effect from the mouth of the Atchafalaya River to Navarre, Florida (FL); Lake Borgne, Lake Pontchartrain, Pensacola Bay and Mobile Bay

A **Tropical Storm Warning** is in effect from the Mississippi/Alabama border to Walton/Bay County Line, FI

Current Details from the National Hurricane Center (NHC)

COORDINATES: 26.9° north, 91.7° west

LOCATION: 235 miles (380 kilometers) south-southwest of New Orleans, Louisiana

MOVEMENT: north at 18 mph (30 kph)

WINDS: 90 mph (150 kph) with gusts to 115 mph (185 kph)

RADIUS OF TROPICAL STORM-FORCE WINDS: 150 miles (240 kilometers)

RADIUS OF HURRICANE-FORCE WINDS: 35 miles (55 kilometers)

MINIMUM CENTRAL PRESSURE: 976 millibars SAFFIR-SIMPSON SCALE RANKING*: Category 1


FORECAST LANDFALL LOCATION: United States (Louisiana)
FORECAST LANDFALL TIMEFRAME: Wednesday evening local time

1st LANDFALL LOCATION: near Ciudad Chemuyil, Mexico (Yucatan Peninsula)

1st LANDFALL TIMEFRAME: approximately 11:00 PM local time October 26 (04:00 UTC October 27)

1st LANDFALL INTENSITY: 80 mph (130 kph) - Category 1

Latest Satellite Picture



Source: NOAA / NASA / Colorado State University (RAAMB)



Discussion

Hurricane Zeta, located approximately 235 miles (380 kilometers) south-southwest of New Orleans, Louisiana, is currently tracking north at 18 mph (30 kph). Zeta continues to exhibit a well-organized cloud pattern on satellite imagery, and its eye feature has stayed fairly well-defined. Strong upper-level cloud outflow is evident over the northern semicircle of the hurricane. Reports from Air Force and NOAA Hurricane Hunter aircraft indicate that the system had continued to strengthen during the past few hours. Surface-adjusted wind speeds are now 90 mph (150 kph), equivalent to a strong Category 1, and the minimum central pressure has fallen to 976 millibars.

Zeta still has a few hours to intensify before it begins to move over the cooler waters of the northern Gulf of Mexico, and southwesterly wind shear is likely to increase by the time the center reaches the Louisiana coast. Even if a little weakening begins later today, however, Zeta should maintain hurricane strength through landfall. The official NHC intensity forecast is near the high end of the model guidance. In 36 hours or so, the global models clearly depict the system as a frontal wave approaching the U.S. East Coast, so the NHC shows an extratropical cyclone at that point and beyond. After 48 hours, the models show the low becoming elongated and absorbed into the frontal zone.

The hurricane has turned northward as a strong mid-level trough moving into Texas will continue to shift eastward during the next 36 to 48 hours. The flow ahead of this trough will cause Zeta to accelerate north-northeastward and move inland along the central Gulf Coast in 6 to 12 hours. On Thursday, the cyclone will then move northeastward on the east side of the trough, at an even faster pace, over the southeastern United States. By early Friday, the system should move east-northeastward in the westerlies and into the western Atlantic Ocean as an extratropical cyclone. The official NHC track forecast is close to the previous one.

Given Zeta's acceleration near and after landfall, strong winds are likely to spread well inland over the U.S. Southeast this evening and early Thursday.

Key Messages from the National Hurricane Center

- 1. A life-threatening storm surge is expected along portions of the northern Gulf Coast beginning later today, with the highest inundation occurring between Port Fourchon, Louisiana, and Dauphin Island, Alabama. Residents in the Storm Surge Warning area should follow any advice given by local officials. Overtopping of local, non-federal levee systems is possible within southeastern Louisiana outside of the Hurricane and Storm Damage Risk Reduction System.
- 2. Hurricane conditions are expected this afternoon and evening within portions of the Hurricane Warning area along the southeastern Louisiana and Mississippi coasts. Tropical storm conditions are expected within portions of the Tropical Storm Warning area along the Alabama and far western Florida Panhandle coasts.
- 3. Strong, damaging wind gusts, which could cause tree damage and power outages, will spread well inland across portions of southeastern Mississippi, Alabama, northern Georgia, the Carolinas, and southeastern Virginia tonight and Thursday due to Zeta's fast forward speed. Wind gusts could be especially severe across the southern Appalachian Mountains on Thursday.
- 4. Through Thursday, heavy rainfall is expected from portions of the central U.S. Gulf Coast into the Mid-Mississippi Valley, Ohio Valley, southern to central Appalachians, and Mid-Atlantic States near and in advance of Zeta. This rainfall will lead to flash, urban, small stream, and minor river flooding.

Additional Information

STORM SURGE: Along the northern Gulf Coast, the combination of a dangerous storm surge and the tide will cause normally dry areas near the coast to be flooded by rising waters moving inland from the shoreline. The water could reach the following heights above ground somewhere in the indicated areas if the peak surge occurs at the time of high tide:

Mouth of the Pearl River to Dauphin Island, AL: 6-9 feet

Port Fourchon, LA to the Mouth of the Mississippi River: 5-8 feet

Mouth of the Mississippi River to the Mouth of the Pearl River, including Lake Borgne: 5-7 feet

Mouth of the Atchafalaya River to Port Fourchon, LA: 4-6 feet

Mobile Bay: 4-6 feet

Dauphin Island AL to AL/FL border: 3-5 feet

Lake Pontchartrain: 3-5 feet

AL/FL border to Navarre FL, including Pensacola Bay: 2-4 feet

Intracoastal City LA to the Mouth of the Atchafalaya River, including Vermilion Bay: 1-3 feet Navarre, FL to Yankeetown, FL, including Choctawhatchee Bay and Saint Andrew Bay: 1-3 feet

The deepest water will occur along the immediate coast near and to the right of the landfall location, where the surge will be accompanied by large and dangerous waves. Surge-related flooding depends on the relative timing of the surge and the tidal cycle, and can vary greatly over short distances.

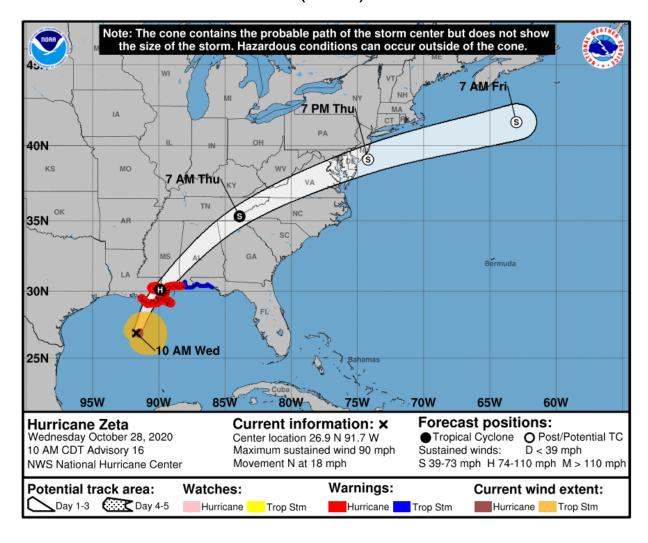
WIND: Hurricane conditions are expected within the Hurricane Warning area on the northern Gulf Coast this afternoon, with tropical storm conditions beginning later this morning. Tropical storm conditions are expected within the Tropical Storm Warning area on the northern Gulf Coast by late today.

Damaging winds, especially in gusts, will spread well inland across portions of southeastern Mississippi, Alabama, and northern Georgia this evening through early Thursday morning, and into the Carolinas and southeastern Virginia on Thursday. Wind gusts could be especially severe across the southern Appalachian Mountains on Thursday.

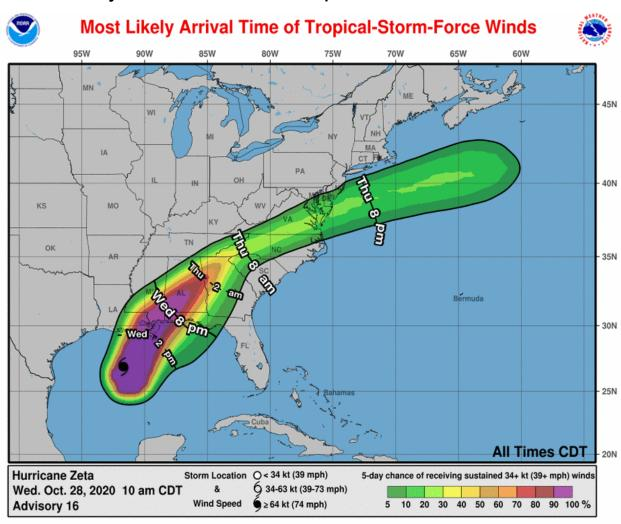
RAINFALL: Areas of heavy rainfall, both in advance of and along the track of Zeta, will impact areas from the central Gulf Coast to the Mid-Mississippi and Ohio Valleys, and eastward into the southern to central Appalachians and Mid-Atlantic today through Thursday. Rainfall totals of 2 to 4 inches with isolated amounts of 6 inches are expected across these areas, resulting in flash, urban, small stream, and minor river flooding.

TORNADOES: A few tornadoes are expected this afternoon through tonight over southeastern parts of Louisiana and Mississippi, southern Alabama, and the western Panhandle of Florida.

National Hurricane Center (NHC) Forecast

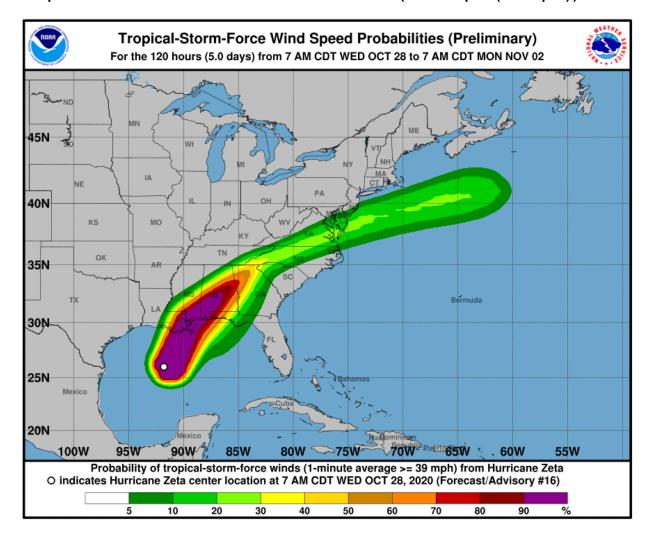


Most Likely Arrival Time of Tropical Storm-Force Winds

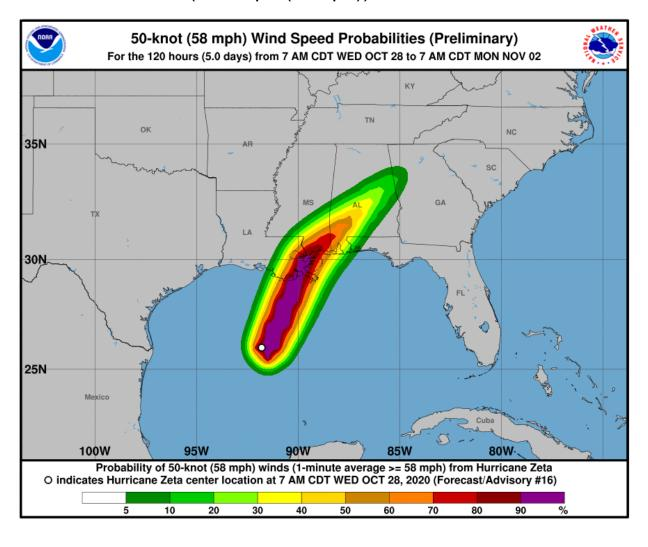


National Hurricane Center: Wind Speed Probabilities

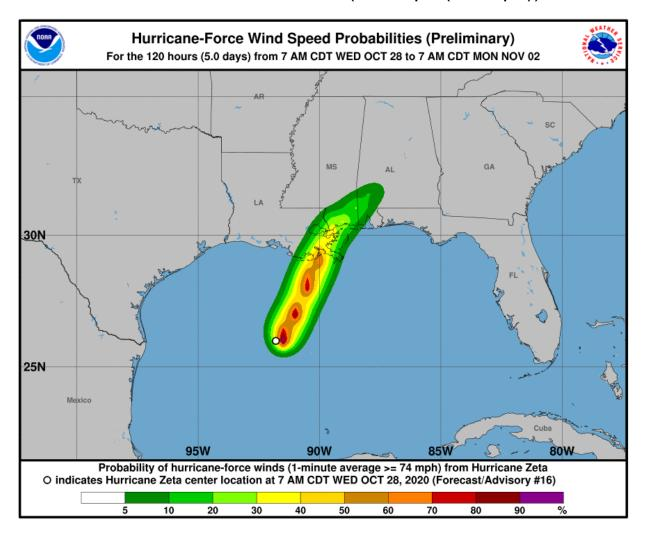
Tropical Storm-Force Wind Probabilities (≥40 mph (65 kph))



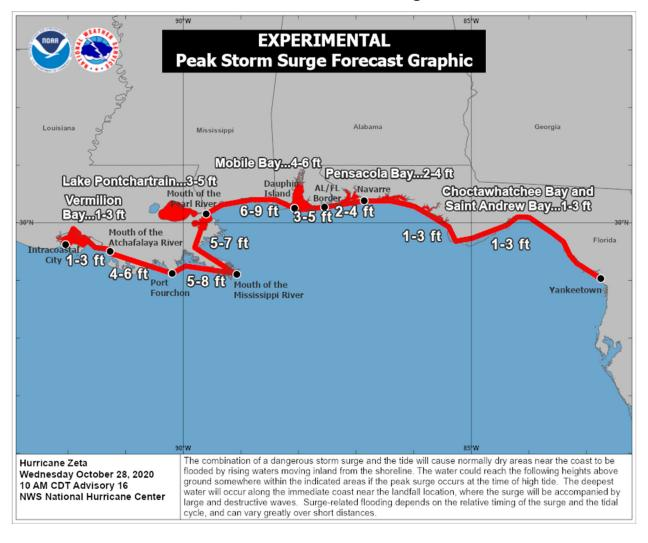
Wind Probabilities (≥60 mph (95 kph))



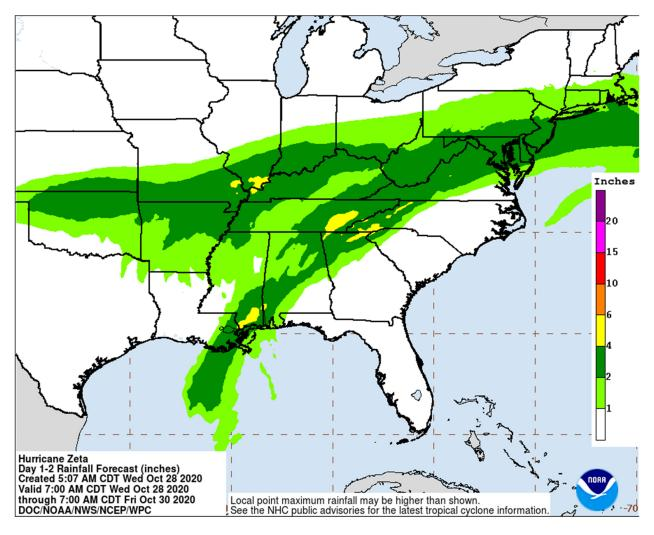
Hurricane-Force Wind Probabilities (≥75 mph (120 kph))



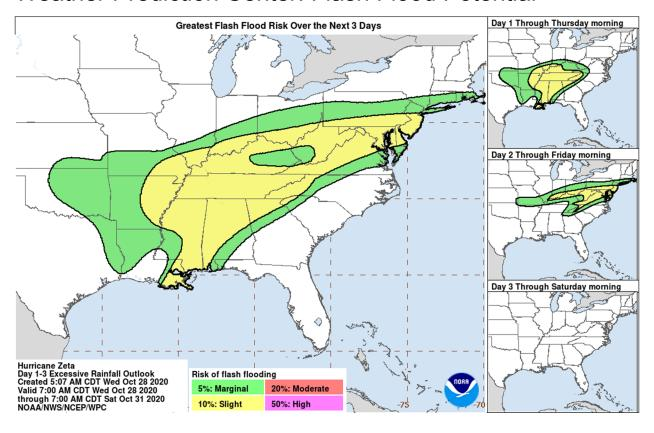
National Hurricane Center: Storm Surge Inundation



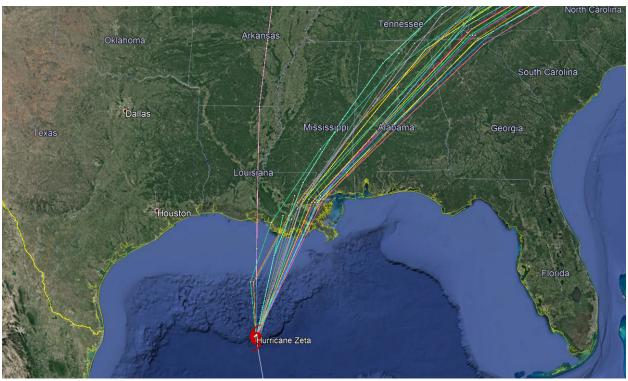
Weather Prediction Center: Rainfall Potential



Weather Prediction Center: Flash Flood Potential



Current 'Spaghetti' Model Output Data



Source: NHC

Additional Information and Update Schedule

Wind intensity forecasts and forecast track information can be found via the National Hurricane Center at www.nhc.noaa.gov

NEXT CAT ALERT: This afternoon after 4:00 PM Central Time (21:00 UTC).

*Tropical Cyclone Intensity Classifications for Global Basins

WIND SPEED			BASINS AND MONITORING BUREAU						
KTS ¹	MPH ¹	KPH ¹	NE Pacific, Atlantic	NW Pacific	NW Pacific	SW Pacific	Australia	SW Indian	North Indian
			National Hurricane Center (NHC)	Joint Typhoon Warning Center (JTWC)	Japan Meteorological Agency (JMA)	Fiji Meteorological Service (FMS)	Bureau Of Meteorology (BOM)	Meteo-France (MF)	India Meteorological Department (IMD)
30	35	55	Tropical Depression	Tropical Depression	Tropical Depression	Tropical Depression	Tropical Low	Tropical Depression	Deep Depression
35	40	65	Tropical Storm	Tropical Storm	Tropical Storm	Cat. 1 Tropical Cyclone	Cat. 1 Tropical Cyclone	Moderate Tropical Storm	Cyclonic Storm
40	45	75							
45	50	85							
50	60	95			Severe Tropical Storm	Cat. 2 Tropical Cyclone	Cat. 2 Tropical Cyclone	Severe Tropical Storm	Severe Cyclonic Storm
55	65	100							
60	70	110							
65	75	120	Cat. 1 Hurricane	Typhoon	Typhoon	Cat. 3 Severe Tropical Cyclone	Cat. 3 Severe Tropical Cyclone	Tropical Cyclone	Very Severe Cyclonic Storm
70	80	130							
75	85	140							
80	90	150							
85	100	160	Cat. 2 Hurricane						
90	105	170				Cat. 4 Severe Tropical Cyclone	Cat. 4 Severe Tropical Cyclone	Intense Tropical Cyclone	
95	110	175							
100	115	185	Cat. 3 Major Hurricane						
105	120	195							
110	125	205				Cat. 5 Severe Tropical Cyclone	Cat. 5 Severe Tropical Cyclone		
115	130	210							
120	140	220	Cat. 4 Major Hurricane Cat. 5 Major Hurricane					Very Intense Tropical Cyclone	Super Cyclonic Storm
125	145	230							
130	150	240		Super Typhoon					
135	155	250							
140	160	260							
>140	>160	>260							

About Aon

Aon plc (NYSE:AON) is a leading global professional services firm providing a broad range of risk, retirement and health solutions. Our 50,000 colleagues in 120 countries empower results for clients by using proprietary data and analytics to deliver insights that reduce volatility and improve performance.

© Aon plc 2020. All rights reserved.

The information contained herein and the statements expressed are of a general nature and are not intended to address the circumstances of any particular individual or entity. Although we endeavor to provide accurate and timely information and use sources we consider reliable, there can be no guarantee that such information is accurate as of the date it is received or that it will continue to be accurate in the future. No one should act on such information without appropriate professional advice after a thorough examination of the particular situation.

Copyright © by Impact Forecasting®

No claim to original government works. The text and graphics of this publication are provided for informational purposes only. While Impact Forecasting® has tried to provide accurate and timely information, inadvertent technical inaccuracies and typographical errors may exist, and Impact Forecasting® does not warrant that the information is accurate, complete or current. The data presented at this site is intended to convey only general information on current natural perils and must not be used to make life-or-death decisions or decisions relating to the protection of property, as the data may not be accurate. Please listen to official information sources for current storm information. This data has no official status and should not be used for emergency response decision-making under any circumstances.

Cat Alerts use publicly available data from the internet and other sources. Impact Forecasting® summarizes this publicly available information for the convenience of those individuals who have contacted Impact Forecasting® and expressed an interest in natural catastrophes of various types. To find out more about Impact Forecasting or to sign up for the Cat Reports, visit Impact Forecasting's webpage at impactforecasting.com.

Copyright © by Aon plc. All rights reserved. No part of this document may be reproduced, stored in a retrieval system, or transmitted in any form or by any means, electronic, mechanical, photocopying, recording or otherwise. Impact Forecasting® is a wholly owned subsidiary of Aon plc.